Overview of the contents and process of the National Research, Innovation and Knowledge Management Road Map for the Marine and Maritime Sectors

Nikki Funke (CSIR) and Marius Claassen (Independent) Seminar on generating inputs for the Development of an Integrated National Maritime Security Strategy for South Africa STIAS, 28-29 July 2022

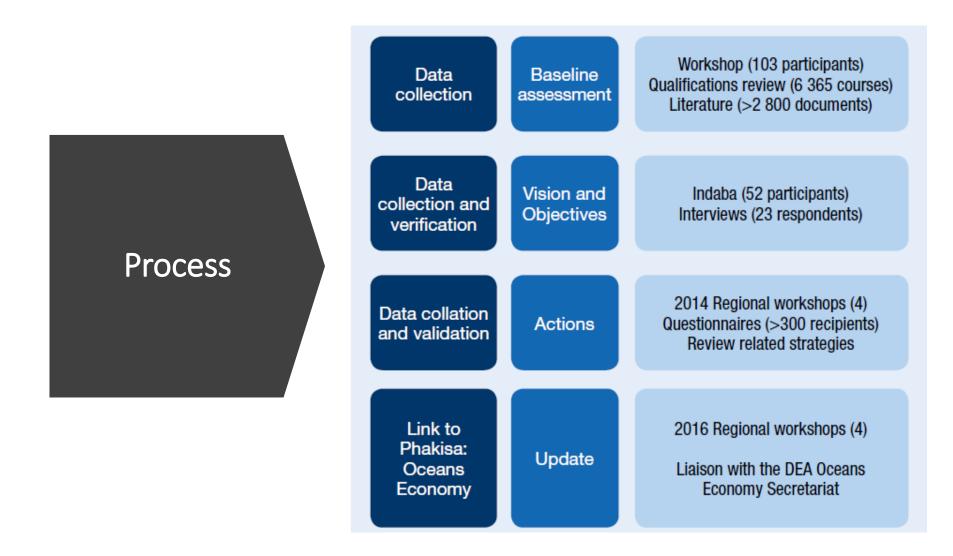



PURPOSE

- SA has 3 924 km of coastline
- SA has a "sea-land" area that is three times bigger than its land size
- SA is positioned on a major shipping route
- SA has eight commercial ports and 44 non-commercial harbours

"South Africans generally do not recognise their country as a maritime nation"







The Maritime Road Map

The specific mission supported by this Road Map is: **"Unlocking South Africa's maritime potential through research, development and innovation"**

The mission supports the following overarching vision: **"By 2030 South Africa is globally recognised as a maritime nation"**

MISSION & VISION

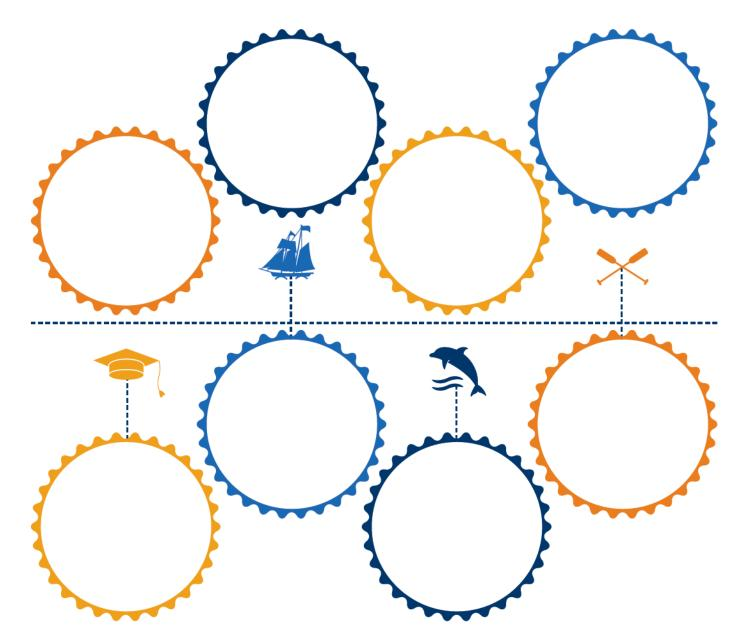
The specific mission supported by this Road Map is: "Unlocking South Africa's maritime potential through research, development and innovation"

The mission supports the following overarching vision:

"By 2030 South Africa is globally recognised as a maritime nation"



A MARITIME NATION



VISION & OBJECTIVES



We have national, regional and international presence and recognition

financing of initiative sector and sustained economic grow

We

We prioritise safety and security and military protection within and beyond our EEZ



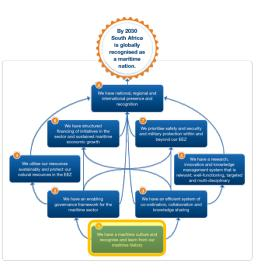
We utilise our resources sustainably and protect our natural resources in the EEZ

> governance framewor maritime secto

We have an encient system of co-ordination, collaboration and knowledge sharing

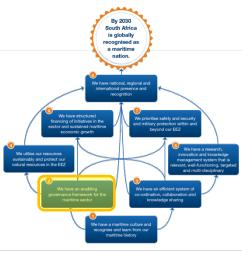
We have a maritime culture and recognise and learn from our maritime history

management system that is relevant, well-functioning, targeted and multi-disciplinary



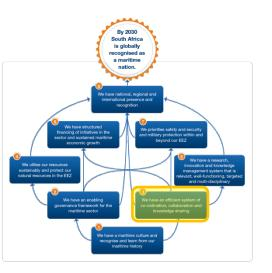
We have a maritime culture and recognise and learn from our maritime history Foster national maritime pride Develop and communicate a co-authored discourse on South Africa's maritime history Support maritime historical and archaeological research, training and facilities



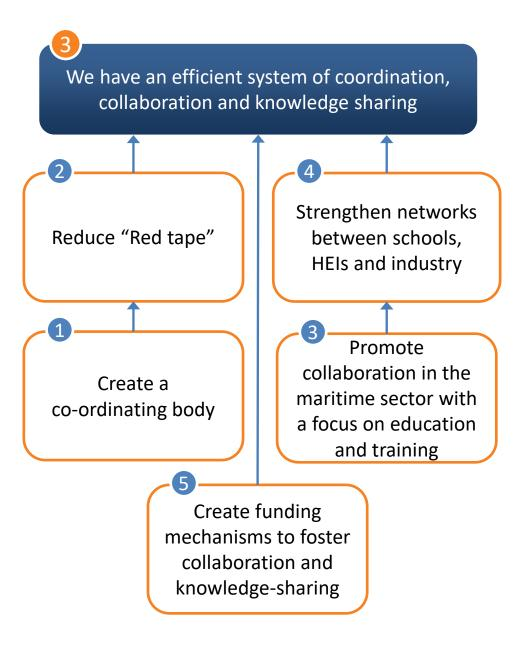


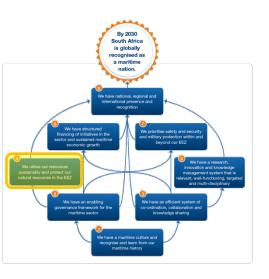
We have an enabling governance framework for the maritime sector





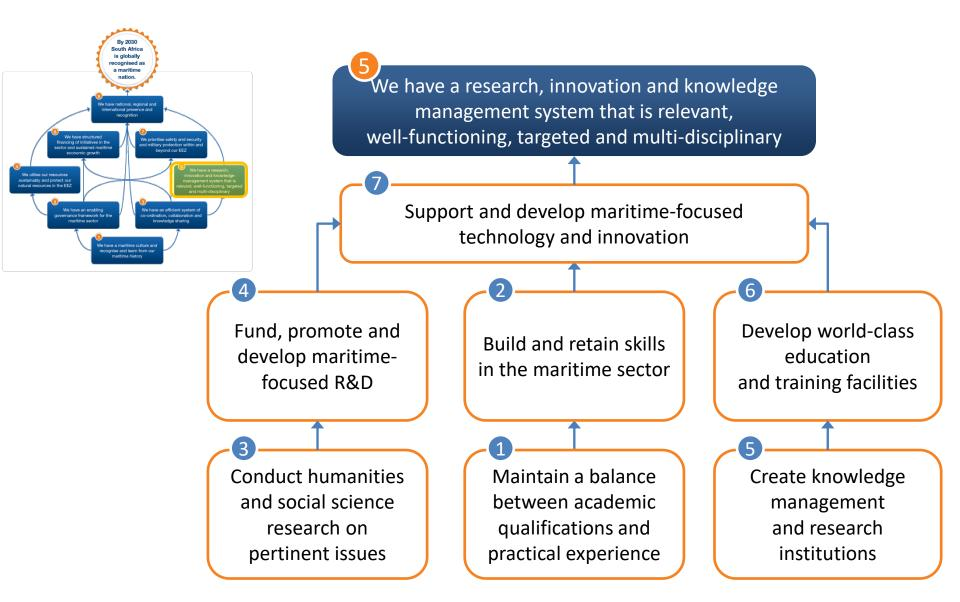


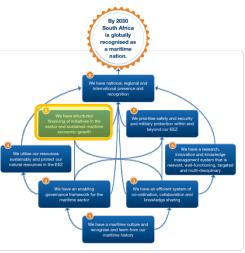




We utilise our resources sustainably and protect our natural resources in the EEZ
Conduct research to conserve marine resources

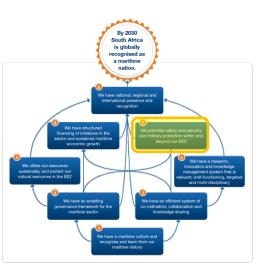






We have structured financing of initiatives in the sector and sustained maritime economic growth





We prioritise safety and security and military protection within and beyond our EEZ

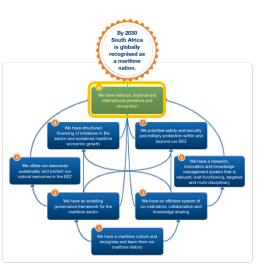
Capitalise on innovative opportunities for collaboration with other African countries

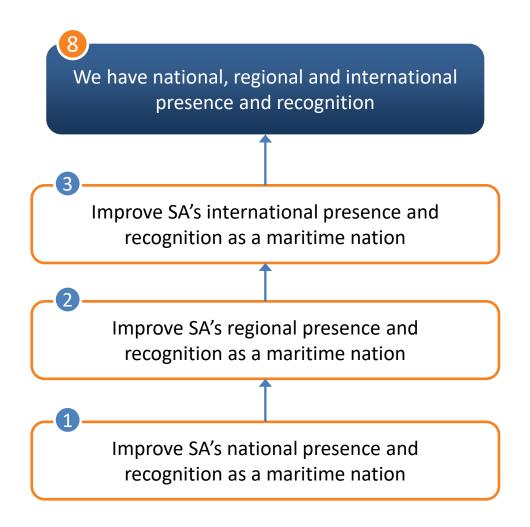
Invest in training in safety and security

Maintain safety and security standards

Enhance technologies and conduct research to promote safety and security











Linking the Maritime Road Map to the development of a Roadmap towards an Integrated Maritime Security Strategy

- Elaborate on Objective 7 of the Maritime Road Map through an additional Road Map development process
- Revisit Desired State and Future State for Objective 7
- Interrogate actions to achieve the Desired State listed in the Maritime Road Map
- Take inspiration from sector and stakeholder engagement process of Maritime Road Map



Thank you for your attention!

 Maritime Roadmap can be accessed at: <u>http://www.waternet.co.za/aquarius/do</u> <u>cs/CSIR_SA_Maritime_Road_Map_DevV</u> <u>3_final.pdf</u>

or

• email me for a copy: nfunke@csir.co.za